ED12

MATTER TWO APPENDICES

INDEX

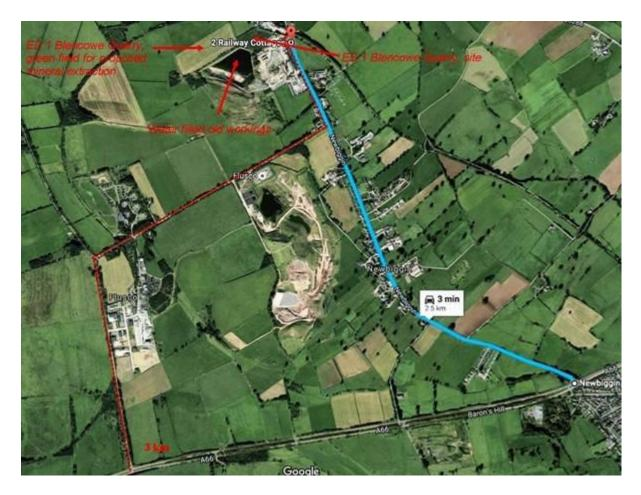
Appendix 1	2
Accessibility Matrices	2
Appendix 2	•
Sequential Approach Matrices	6
Appendix 3	
Co-location Potential Matrices	8
Appendix 4	
Proximity to Housing Matrices	9
Appendix 5	10
Environmental Assets Matrices	
Appendix 6	11
Visual and Landscape Matrices	
Appendix 7	17
Flusco Lodge ED5 Submission, Response and Properties	

Accessibility Matrices

For ED1 Blencowe the Accessibility matrix (see below) shows a score of one tick, noting that it is 3km to the A66 with a potential to reduce this to 2km. Given the location of the site and road network it is hard to see how the 33% reduction can be achieved. Even routing vehicles through Newbiggin village only reduces the distance to 2.5km (see Figure 1)

	I wermy		1		D. Control of the Con	
2. Accessibility	Access to existing rail facilities			NR4 – Manage mineral resources sustainably and	Will the option:	CS
	Access to existing primary road network	1	Distance to A66 3km – potential alternative access 2km.	minimise waste SP2 – To improve access to services, facilities the countryside and open spaces - reduce waste miles by promote the movement or rail and limit or reduce the of climate change gases	 improve access to recycling and composting services, where possible within local communities using sustainable transport choices? 	
	Potential for rail access	xx				
	Access to proposed primary road network				promote the movement of waste by rail and limit or reduce the emission of climate change gases and other	
	Good local road accessibility				air pollutants as a result?	

Figure 1 ED1 Blencowe Quarry, site and routes to the A66



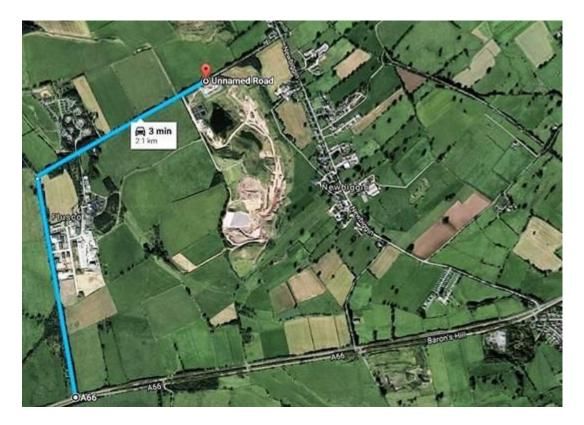
For ED31 Flusco the first Accessibility matrix (see below) score two ticks noting that *it has access to existing primary road net work*. Given the location of the site and road network it is hard to see how this score was achieved. In this case the primary road net work is not the A66 which is 2.1 km away but presumably the unnamed road. (see Figure 2).

2.¶ Accessibility¤	Access to existing¶ rail facilities=		×	NR4'Manage mineral¶ resources sustainably and¶	'Nil) the options¶	CS1×
	Access to existing primary road networks	YYx	ĸ	minimise waste¶ SP2—To improve access¶ to services, facilities the¶	improve-access to recycling and composting services, where possible within local communities using f	
	Potential-for-rail#	н	×	countryside and open=	sustainable transport choices?×	
*	access×	ХХπ	a.	spaces=	reduce waste miles by road and promote the movement of wasterby rail and limit or reduce the emission of climate change gases and other air pollutants as 3 result?	×
	Access to proposed primary road networks	*	*			
	Good:local:road¶	×	*			

This was subsequently modified (see below) to *Close to A66 and then 4km to M6 and the site still gets two ticks(see below)*. Again it is hard to understand how this score was achieved.

2. Accessibility	Access to existing rail facilities		
	Access to existing primary road network	Close to A66 and then 4km to M6 motorway junction	~ ~
	Potential for rail access	No potential, but good road access to railway at Penrith	X
	Access to proposed primary road network	5 A	
	Good local road accessibility		

Figure 2 ED31 Flusco, site and routes to the A66



Despite these assurances about access Newbiggin residents have been suffering from the waste operations at Flusco since 2006. The Dacre, Stainton, Newbiggin Community Newsletter reports in February/ March (see below) that following a traffic survey no weight limit could be imposed on the road through the village from the A66 until2017 but a Unsuitable for Heavy Vehicles sign would be erected. The March/April newsletter (see below) reports that an Unsuitable for Heavy Vehicles sign will be erected to encourage drivers not to go through the village but these are not legally enforceable. Following the erection of the Unsuitable for Heavy Vehicles sign at the Newbiggin/A66 junction vehicles from the east are now taking the next right hand road, Hammershaft Lane (see Figure 3) opposite the entrance to Flusco Lodge Quarry, to drive to ED31Flusco. This is definitely a single track lane so lorries using it are being confronted by angry farmers driving their tractors and trailers causing chaos before proceeding to drive through Newbiggin.

News from Dacre Parish Council

www.dacreparish.org.uk

Traffic through Newbiggin

Late last year the operators of the recycling centre at Flusco applied for an extension to the expiry date of their planning permission. The parish council took the opportunity to again raise with the County Council the issue of traffic accessing

the centre through Newbiggin. Measures to minimize traffic flow had been part of the original 2005 application, but were never implemented.

As a result the site operators have now drawn up a plan as follows :-

- operators of HGVs using the site are to instruct their drivers to avoid Newbiggin, instead using the Aldby junction;
- the sign on the west-bound A66 at the Stainton/Newbiggin junction will be modified to read "Recycling Centre, Flusco Landfill," directing traffic onwards to the Aldby junction (at present the sign only directs traffic to the landfill site, and does not mention the recycling centre);
- a sign has been erected at the exit to the Recycling Centre encouraging users to turn left out of the site instead of right into Newbiggin;
- CCCs and EDC's Recycling Centre web-pages will be modified to omit the address of the site as 'Newbiggin,' to ask users to avoid Newbiggin, and to provide a preferred route map to the Aldby junction (both have already made the changes.)

None of these measures have any legal status, and will depend on the goodwill of users of the recycling centre. However, it is hoped this will result a reduction in the recycling traffic through the village. It is expected that most of these measures will be in place within the next three months, although the A66 signs may take longer as they have to be agreed with the Highways Agency.

HameSeekers Register - for those looking to huy a low-cost home

There are still 2 vacancies. If anyone is interested in applying for co-option, contact the Clerk Becx Carter 077866 78283

Dacre Parish - Councillor Details

Bob Price 01768 840640/07790 784635 bob@theprices.me.uk

Judith Derbyshire 01768895418 judithdacrecllr@gmail.com

info@lakesfreerange.co.uk

Nav4adventure@gmail.com

lodgefarm@hotmail.co.uk

millrigg@tiscali.co.uk

pellithorn@aol.com

07969 626373 chris.bolton@vertigodisplays.com

Alan Rich (Chairman) 01768 483910 a.j.rich@gmx.co.uk

01768 890247

017684 83336

07749 364248

017684 86446

David Brass

Chris Bolton

Joe Faulkner

Pat Ellithorn

John Cameron

Dacre Parish Council meetings 2016 - Mondays 7pm 22nd February - Dacre Village Hall 21st March - Blencow Village Hall

18th April - venue TBC

David Mallinson 017684 86162

dacreparishclerk@yahoo.co.uk

9th May - Jury Meeting - Newbiggin Village Hall

16th May AGM & Annual Parish Meeting - Newbiggin VH

20th June - Blencow Village Hall

18th July - Dacre Village Hall


19th September - venue TBC

17th October - Dacre Village Hall

21st November - Blencow Village Hall

16th January 2017 - Newbiggin Village Hall

Figure 3 Hammershaft Lane route from the A66



Flusco Lodge Quarry ED5 also scores two ticks (see below) but in the Summary of overall assessment at the end of the matrix it has the *caveat 'Direct access onto A66may be an issue for Highways Agency*.' In fact the suitability of the access to ED5 Flusco Lodge has been cleared with the Highways Agency and in addition the site has an existing permission to construct a new access from the A66 to the east of the current access at the site of an existing planning permission for a petrol filling station.



Summary of overall assessment: Direct access onto A66 may be an issue for Highways Agency. This is a site in the open countryside, away from settlements, and whilst a former quarry and bricky considered to be a suitable location for a built waste management facility.

To sum up the Accessibility matrices for the three sites are flawed

Sequential Approach Matrices

For ED1 Blencowe the Sequential Approach matrix (see below) the waste site two ticks for being brownfield and two for being allocated for waste management or employment use with the comment that part was allocated as employment land in the Eden District Council (EDC) 1996 Local Plan. Subsequently as a search are for minerals it gained two crosses as a greenfield site. Yet still was considered a suitable site for mineral working.

ED5 Flusco Lodge was given one cross as a green field site with the caveat that although most of the site was brownfield that within the National Park was greenfield. As stated in Part 1 the only part that Cumbria's MWDP can consider is that outside the National Park. A correct assessment would be one tick as a brownfield site with the note that another part of site is within the National Park.

It gained a further two crosses as it was not was allocated as employment land in the EDC 1996 Local Plan. It is interesting to note that at the enquiry into EDC 1996 Local Plan the inspector agreed to our representation that the site was well hidden and suitable for some suitable industrial use but that 'EDC seemed intent on converting greenfield sites [North Lakes Business Park site] to brownfield sites and converting brownfield sites to greenfield sites' [Flusco Lodge]. Given that the inspector was an independent authority on planning matters the EDC exclusion of Flusco Lodge as an employment site must carry little weight. Interestingly in 1997 EDC recommended approval of an application for the site for limestone quarrying and processing that would employ people. (see Figure 1).

Figure 1

Planning Application 97/9015

Number:

Site Address: FLUSCO LODGE QUARRY PENRITH

Description: CONSOLIDATING APPLICATION PLUS EXTRA LAND

FOR LIMESTONE QUARRYING AND PROCESSING

Application Status: Live

Date Valid: 29 July 1997

Decision:

Decision Date:

Decision

Level/Committee:

Appeal: No

Case Officer and Development Control 01768 864671

Phone No.:

Applicant Name & Lakeland Minerals Ltd

Address: Flusco Offices Penrith Cumbria


Agent Name & Stephen Stephenson

Address: 1 New Road Kendal Cumbria LA9 4AY

PROPOSED DEVELOPMENT An application has been submitted to the County Council for the determination of a review of conditions together with the incorporation of additional land for limestone quarrying at Flusco Lodge Quarry, Dacre. The Environment Act 1995 provided for a review and updating of planning permissions at Minerals Sites, where the predominant minerals permission was granted before 22 February 1982. This was to ensure that all sites operate to modern standards which reflect best current practice. The current application has been received in respect of this requirement. The relevant extant planning permissions relating to this site were granted under references PA214 on 1 March 1950 and PA2556 on 10 January 1969. The former of these established the principle of quarrying within the area of permission whilst the latter was an additional, but integral additional strip of land which formed part of the quarried area. Under planning condition 2, this additional area was granted permission only to 31 January 1971. To incorporate both the 'Review' scheme and the planning application for the additional area this application has been submitted to cover both, so that if planning permission is granted, one consolidating consent could be issued. The site is bound by the A66 to the north and extends southwards over an area of approximately 22 Ha. Additionally, the boundary between Cumbria County Council and the Lake District National Park Authority runs diagonally across the middle of the site and is therefore within two Mineral Planning authorities. In terms of quarry development, the site is divided by the planning boundary into a northern and southern quarry area. The northern area, which lies within a Landscape of County Importance, has been substantially quarried whilst the southern area has yet to be developed. It is anticipated that the guarrying activities would take place in four phases over a period expected to run until the year 2017. The extraction proposed during this time would yield some 1.8 million tonnes of limestone. The effect of the proposal on residential amenity is expected to be minimal. The nearest dwelling to the site is situated some 600 metres away and with appropriate operational conditions, the level of disturbance could be minimised. The site would be served by the A66, which is dual carriageway at this point. In terms of the visual impact, views of the quarry from the village of Stainton to the east and from the adjacent A66 would be restricted by a combination of tree cover and topography. Additional strategic planting could serve to further screen any activity on the site. Whilst there are longer distance potential views from the higher parts of Penrith, any impact is lost over a distance of 4 Km. It is proposed that following the completion of each of the four phases, progressive restoration work would take place and culminate in a final restoration proposal which would incorporate the planting of broadleaf woodland/tree cover, shrub planting, the establishment of field boundaries and the creation of new agricultural pasture. In terms of blasting, dust and noise levels, it is anticipated that through the imposition of appropriate conditions attached to any grant of planning permission the relative levels of each of these could be satisfactorily monitored. RECOMMENDATION: That subject to the imposition of appropriate operational, restoration and aftercare conditions, the County Council be advised that this Council has no objection to the approval of planning application reference 97/9015.

Co-location Potential Matrices

For ED1 Blencowe the Co-location Potential matrix the waste site is labelled as large enough to accommodate more than one facility. For ED5 Flusco Lodge as an area for waste processing or minerals extraction this parameter is ignored. Yet Flusco Lodge in part A of Figure 1 has at least 4 hectares of well hidden lower quarry area with good access. Unless more than 4 hectares is regarded as essential for more than one facility why was the site ignored in this respect?



In contrast for ED2 North Lakes business Park 2 to 3 ha was considered adequate for modern covered waste facilities (see below).

ED2 North Lakes Business Park, Flusco

Reason for withdrawal: Land adjacent to this industrial estate has been laid out for further development, not compatible with waste management facilities.

General

A larger area was previously identified for modern covered waste treatment facilities, on around 2-3ha. This is not a preferred site, nearby alternatives seem more appropriate.

Appendix 4

Proximity to Housing Matrices

For ED1 Blencowe the Proximity to Housing matrix as a waste site is shown with one cross, as parts of the village within 200metres. Subsequently as a minerals site it is noted that about (sic) 4 houses are within 250 metres and a further 5 houses are within 250 metres of the access road and gets two crosses. In fact some appear to be within about 135 metres of the proposed area

In contrast ED5 Flusco Lodge gets no ticks for having no houses within 250 metres. The nearest house is 690 metres away so what distance does a site need to get even one tick for this matrix parameter?

Environmental Assets Matrices

For ED1 Blencowe the Environmental Assets matrix the waste site is shown with one tick against *Potential to enhance* - it notes that extension into the old quarry should include enhancement to the Great Crested Newt habitat. How this will achieved is left open and is probably unanswerable. *Indirect adverse effects to adjacent sites*, the Great Crested Newt adjacent habitat site, gains a question mark but it is noted that the development is unlikely to adversely affect it. As a potential quarry the matrix format has been changed but it is noted that consideration is also needed about impacts on the adjacent the Great Crested Newts. It is hard to imagine that the opening of a quarry next to a flooded old quarry workings (shown black in Figure 1 below) in fissured limestone will not have an adverse effect on this aquatic habitat to the detriment of its fauna and flora

In contrast ED5 Flusco Lodge only gains a question mark even though it is noted that development is unlikely to adversely affect the adjacent UK Priority Habitat of Hay Meadows and Pastures. It gains one tick for no impact on Local Sites or priority species habitats. What is required to gain two ticks.?

Overall the assessments seem to lack academic rigour more driven by wishful thinking than fact.

Figure 1



Visual and Landscape Matrices

For ED1 Blencowe the Visual and Landscape matrix the waste site is shown with two ticks as not likely to impact on nationally designated landscape areas.

In contrast ED5 Flusco Lodge only gains one cross for this parameter *as the site falls partly within the* Lake District National Park. As stated earlier the area within the Lake District National Park is not relevant to this Cumbria County Council's Development Plan. The question is what impact will waste treatment or mineral workings have on the adjacent National Park? Figures 1 shows the OS map of the site with the National Park boundary in orange running on the south of the A66 until it reaches the entrance to ED5 Flusco Lodge. Figure 2 shows it as a three dimensional projection.

Figures 1

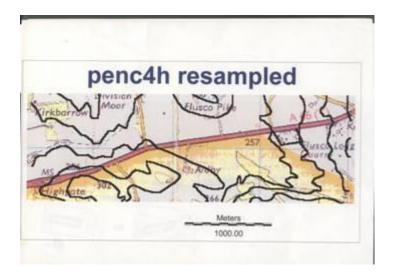


Figure 2

The terrain rises steadily along the A66 until it reaches 257 metres just beyond the quarry entrance. Views of the quarry from the adjacent National Park are very limited as the site is in dead ground and also screened by the field wall the old stone barns and the old 1950s quarry buildings and 60 feet high kilns. In addition the quarry floor is at least ten feet down. Figure 3 shows two low oblique APs of the quarry. The top one is looking in a westerly direction toward the National Park and the second looks at the site from the northwest.

Figure 3



Stress has been given to the adjacent footpath in the National Park inferring the site has a significant impact on it. A mentioned earlier the site is largely screened from the path, in addition it should be remembered that any map simplifies reality, lines on maps are simply lines on maps. The footpath in question was the route for Newbiggin villagers to walk to Dacre Church. Following the map they would have walked over the face of ten feet deep 1800s quarry working only filled 20 years ago. Having survived that they would have to go down two very steep gorse cover scarp slopes. Figure 4 shows the actual footway well away from the site.

Figure 4

Actual route of public footpath adjacent to Flusco Lodge Quarry



Similarly the site is well screened from the A66 (see Figure 5) .



Figure 5

It is not without significance that Eden District Council had no objections to the development of the whole site (see Figure 6 Planning Application 97/9015 below). It can be seen that the landscape factors for the site were closely examined. It noted that .'The northern area, which lies within a Landscape of County Importance, has been substantially quarried whilst the southern area has yet to be developed. It is anticipated that the quarrying activities would take place in four phases over a period expected to run until the year 2017. The extraction proposed during this time would yield some 1.8 million tonnes of limestone. The effect of the proposal on residential amenity is expected to be minimal. The nearest dwelling to the site is situated some 600 metres away and with appropriate operational conditions, the level of disturbance could be minimised. The

site would be served by the A66, which is dual carriageway at this point. In terms of the visual impact, views of the quarry from the village of Stainton to the east and from the adjacent A66 would be restricted by a combination of tree cover and topography'.

Figure 6

EDC 1997 recommended approval of an application for the site.

Planning Application

97/9015

Number:

Site Address: FLUSCO LODGE QUARRY PENRITH

Description: CONSOLIDATING APPLICATION PLUS EXTRA LAND

FOR LIMESTONE QUARRYING AND PROCESSING

Application Status: Live

Date Valid: 29 July 1997

Decision:

Decision Date:

Decision

Level/Committee:

Appeal: No

Case Officer and

Development Control 01768 864671

Phone No.:

Applicant Name & Lakeland Minerals Ltd

Address: Flusco Offices Penrith Cumbria

Agent Name & Stephen Stephenson

Address: 1 New Road Kendal Cumbria LA9 4AY

PROPOSED DEVELOPMENT An application has been submitted to the County Council for the determination of a review of conditions together with the incorporation of additional land for limestone quarrying at Flusco Lodge Quarry, Dacre. The Environment Act 1995 provided for a review and updating of planning permissions at Minerals Sites, where the predominant minerals permission was granted before 22 February 1982. This was to ensure that all sites operate to modern standards which reflect best current practice. The current application has been received in respect of this requirement. The relevant extant planning permissions relating to this site were granted under references PA214 on 1 March 1950 and PA2556 on 10 January 1969. The former of these established the principle of quarrying within the area of permission whilst the latter was an additional, but integral additional strip of land which formed part of the quarried area. Under planning condition 2, this additional area was granted permission only to 31 January 1971. To incorporate both the 'Review' scheme and the planning application for the additional area this application has been submitted to cover both, so that if planning permission is granted, one consolidating consent could be issued. The site is bound by the A66 to the north and extends southwards over an area of approximately 22 Ha. Additionally, the boundary between Cumbria County Council and the Lake District National Park Authority runs diagonally across the middle of the site and is therefore within two Mineral Planning authorities. In terms of quarry development, the site is divided by the planning boundary into a northern and southern quarry area. The northern area, which lies within a Landscape of County Importance, has been substantially quarried whilst the southern area has yet to be developed. It is anticipated that the quarrying activities would take place in four phases over a period expected to run until the year 2017. The extraction proposed during this time would yield some 1.8 million tonnes of

limestone. The effect of the proposal on residential amenity is expected to be minimal. The nearest dwelling to the site is situated some 600 metres away and with appropriate operational conditions, the level of disturbance could be minimised. The site would be served by the A66, which is dual carriageway at this point. In terms of the visual impact, views of the guarry from the village of Stainton to the east and from the adjacent A66 would be restricted by a combination of tree cover and topography. Additional strategic planting could serve to further screen any activity on the site. Whilst there are longer distance potential views from the higher parts of Penrith, any impact is lost over a distance of 4 Km. It is proposed that following the completion of each of the four phases, progressive restoration work would take place and culminate in a final restoration proposal which would incorporate the planting of broadleaf woodland/tree cover, shrub planting, the establishment of field boundaries and the creation of new agricultural pasture. In terms of blasting, dust and noise levels, it is anticipated that through the imposition of appropriate conditions attached to any grant of planning permission the relative levels of each of these could be satisfactorily monitored. RECOMMENDATION: That subject to the imposition of appropriate operational, restoration and aftercare conditions, the County Council be advised that this Council has no objection to the approval of planning application reference 97/9015.

Thus the impact of waste or mineral working at the site on the adjacent National Park are shown to be acceptable to be acceptable.

Flusco Lodge ED5 Submision, Response and Properties

It is not without significance that Eden District Council had no objections to the development of the whole site (see Figure 2 Planning Application 97/9015 below). It can be seen that the landscape factors for the site were closely examined.

Figure 2

Planning Application Number 97/9015 Site Address FLUSCO LODGE QUARRY PENRITH Description: CONSOLIDATING APPLICATION FOR EXTRA LAND FOR LIMESTONE QUARRYING AND PROCESSING

PROPOSED DEVELOPMENT An application has been submitted to the County Council for the determination of a review of conditions together with the incorporation of additional land for limestone quarrying at Flusco Lodge Quarry, Dacre. The Environment Act 1995 provided for a review and updating of planning permissions at Minerals Sites, where the predominant minerals permission was granted before 22 February 1982. This was to ensure that all sites operate to modern standards which reflect best current practice. The current application has been received in respect of this requirement. The relevant extant planning permissions relating to this site were granted under references PA214 on 1 March 1950 and PA2556 on 10 January 1969. The former of these established the principle of quarrying within the area of permission whilst the latter was an additional, but integral additional strip of land which formed part of the quarried area. Under planning condition 2, this additional area was granted permission only to 31 January 1971. To incorporate both the 'Review' scheme and the planning application for the additional area this application has been submitted to cover both, so that if planning permission is granted, one consolidating consent could be issued. The site is bound by the A66 to the north and extends southwards over an area of approximately 22 Ha. Additionally, the boundary between Cumbria County Council and the Lake District National Park Authority runs diagonally across the middle of the site and is therefore within two Mineral Planning authorities. In terms of guarry development, the site is divided by the planning boundary into a northern and southern quarry area. The northern area, which lies within a Landscape of County Importance, has been substantially quarried whilst the southern area has yet to be developed. It is anticipated that the guarrying activities would take place in four phases over a period expected to run until the year 2017. The extraction proposed during this time would yield some 1.8 million tonnes of limestone. The

effect of the proposal on residential amenity is expected to be minimal. The nearest dwelling to the site is situated some 600 metres away and with appropriate operational conditions, the level of disturbance could be minimised. The site would be served by the A66, which is dual carriageway at this point. In terms of the visual impact, views of the quarry from the village of Stainton to the east and from the adjacent A66 would be restricted by a combination of tree cover and topography. Additional strategic planting could serve to further screen any activity on the site. Whilst there are longer distance potential views from the higher parts of Penrith, any impact is lost over a distance of 4 Km. It is proposed that following the completion of each of the four phases, progressive restoration work would take place and culminate in a final restoration proposal which would incorporate the planting of broadleaf woodland/tree cover, shrub planting, the establishment of field boundaries and the creation of new agricultural pasture. In terms of blasting, dust and noise levels, it is anticipated that through the imposition of appropriate conditions attached to any grant of planning permission the relative levels of each of these could be satisfactorily monitored.

RECOMMENDATION: That subject to the imposition of appropriate operational, restoration and after-care conditions, the County Council be advised that this Council has no objection to the approval of planning application reference 97/9015.

. It notes that 'The effect of the proposal on residential amenity is expected to be minimal. The nearest dwelling to the site is situated some 600 metres away and with appropriate operational conditions, the level of disturbance could be minimised. The site would be served by the A66, which is dual carriageway at this point. In terms of the visual impact, views of the quarry from the village of Stainton to the east and from the adjacent A66 would be restricted by a combination of tree cover and topography. Additional strategic planting could serve to further screen any activity on the site. Whilst there are longer distance potential views from the higher parts of Penrith, any impact is lost over a distance of 4 Km.'

This contrasts sharply with the 2010 plan concluded that:

ED 5 Flusco Lodge Quarry. Stainton

1.84⁷ This site, partly within the National Park, has been suggested for consideration for waste management facilities and for aggregate and building stone quarrying. This is a site in the open countryside. a^wa^y from settlements, and whilst a former quarry and brickworks it is not considered to be a suitable location for a built waste management facility - this is not a preferred site.

This mantra has been repeated into the revised plan despite strong evidence shown in the other appendices to disprove it

On balance the impact on the adjacent National Park is likely to be minimal and the positive properties of the site far outweigh them.

PLANNING AND COMPULSORY PURCHASE ACT 2004

TOWN AND COUNTRY PLANNING
(LOCAL PLANNING) (ENGLAND) REGULATIONS 2012

REGULATION 19 CONSULTATION

PRE SUBMISSION DRAFT CUMBRIA MINERALS AND WASTE LOCAL PLAN 2015 REPRESENTATIONS BY MONDAY 4 JULY 2016

Your Representation (please continue on a separate sheet or expand the box as necessary). Cumbria County Council has not considered the brown field site Flusco Lodge Quarry, Stainton, Penrith, Cumbria for its draft Minerals and Waste Local Plan 2015 to 2030. This despite having identified the site in 2007 in its Minerals and Waste Development Framework both as a potential waste management site and as a potential quarry site for limestone and sandstone building stones and aggregates. In 2011 the site was put forward to Cumbria County council Minerals and Waste Local plan programme as a Sustainable Development Project Given the changes since then it should have been considered for the Cumbria Minerals and Waste Local Plan 2015 to 2030. In many ways the site is far preferable than the draft's ED1 Blencowe Quarry site at Newbiggin.

The 2010 plan concluded that:

ED 5 Flusco Lodge Quarry. Stainton

1.84 This site, partly within the National Park, has been suggested for consideration for waste management facilities and for aggregate and building stone quarrying. This is a site in the open countryside. a^wa^y from settlements, and whilst a former quarry and brickworks it is not considered to be a suitable location for a built waste management facility - this is not a preferred site.

This was based on incorrect data eq

Environmental assets

1.848: a Special Roadside Verge is 50m away, . (see A below) on the other side of the A66. It is also 500m from Dalemain House and grounds -Registered Historic Park and Garden, the Lake District National Park boundary runs across the southern part of the site. (see B below)

1.850 A public footpath runs along the western edge of the site. (see C below)

A This is in fact at the far side of a dual carriageway with a wide wooded central reservation.

B Factually incorrect the relevant details are the quarry at 800 feet is separated from Dalemain at 500 feet by about 2.4 km which includes a very steep wooded fault line scarp.

C The footpath is about 3 metres away in the adjacent field.

The result is that the site has been totally ignored for the current plan yet it is in many ways better than the

ED 1 Blencowe Quarry that was considered.

Flusco Lodge has the benefits of:

Good access from the A66

Well away from dwellings.

It is well screened on a flat plateaux landscape and is only overlooked from the east from the east fellside at a range of about 8 miles. The quarry at 800 feet is separated from Dalemain at 500 feet by about 2.4 km which includes a very steep wooded fault line scarp.

1. SP7/D12 Quarrying

The site is ideal for use of the dormant guarry and brickworks as a environmentally friendly, low impact quarrying operation. This would extract the stone mechanically, without explosives, using skilled labour. It has significant reserves of both hard Carboniferous limestone suitable for building stone and orange grey Carboniferous sandstone Bore holes show that there are four metres of hard carboniferous limestone over one and a half metres of sandstone. In addition the eastern side the face is from 20 to 40 of hard carboniferous shattered limestone as a readily available reserve. The product range would include random rubble and hand dressed walling stone, gate stoops, architectural 'wild stones' and stone armour for river bank protection. Burnt lime could be an additional product made in the traditional manner using the old kiln on site and wood fuel to produce a range of traditional lime mortars to provide building stone for new buildings to match the local vernacular building materials and for the repair of existing vernacular buildings. The orange grey Carboniferous sandstone is needed for repairs as it was used extensively locally for the window and door surrounds in the local buildings prior to the introduction f the hard red Permian sandstone in about the mid 19th century. In addition limestone could be burnt in the C19th kiln after restoration. The guick lime to be used to produce traditional lime plasters and lime putty for local building work. Associated with this could be a traditional building skills centre and an information centre featuring vernacular Cumbrian architecture, materials and methods.

- 2 SP3/DC9Green waste composting Given its location, screening and access the site is ideal for green waste windrow composting.
- 3 SP3/DC11 Recycled and Landfill using inert waste for the restoration Using inert waste for the restoration of the old mineral workings and the A66 landfill area not restored Wimpey Ltd as required by their planning permission. The site has been used for such activities in the past and has been accepted in the CCC as a potential transfer station site (appendices 1 and 2)

The site

Flusco Lodge quarry has a long history of industrial use. It has certainly operated with its lime kiln since the 1860s. In 1955, under the 1947 planning legislation, an area of 7ha was granted planning permission for quarrying and brickworks. Permission was subsequently granted to extend the guarry to the east for ten years. Due to the establishment of the Lake District National Park about 40% of the guarry now lies within the park. Under the 1999 Environment Act both parts of the 7 ha of the quarry were classified as dormant. Following the break in quarrying and brick making operations the guarry was used to deposit spoil during the dualling of the A66 Stainton bye-pass and subsequently during the next phase of building the second carriageway of the A66. The landfill area was not restored Wimpey Ltd as required by their planning permission. Permission was then given to build one of a pair of petrol filling stations on part of the quarry abutting the A66. The development was started but has yet to be completed and has permission for a new entrance and exit points to the quarry. The next use of the quarry was by the privatised arm of Cumbria County Council for recycling and depositing inert waste during the resurfacing of the M6 at Penrith. In 1995 a submission was made for part of the guarry to be included in the Eden District Council's five year plan as suitable for industrial use. This was rejected by the council. However the inspector after considering the proof of evidence presented recorded in his report that the site was suitable for some form of industrial use.

The next use of the quarry was as an adventure centre for mini racing car events, quads and of the road driving. This was granted following a noise test for the effect of this on the village of Stainton. Following a serious fire at Alba Proteins factory, the owners were approached by Eden District Council planning officers to see if they would consider allowing the factory to relocate to the site. This suggestion was rejected by the owners.

In 2011 an approach was made by L & W Wilson for a lease for quarrying, waste recycling and inert materials disposal.